

<u>Saint Elizabeth's Knowledge Mat</u>



North Yorkshire Moor

Brecon Beacons

Year: 4 **Subject:** Geography **Topic:** Landscapes – Rivers and Mountains

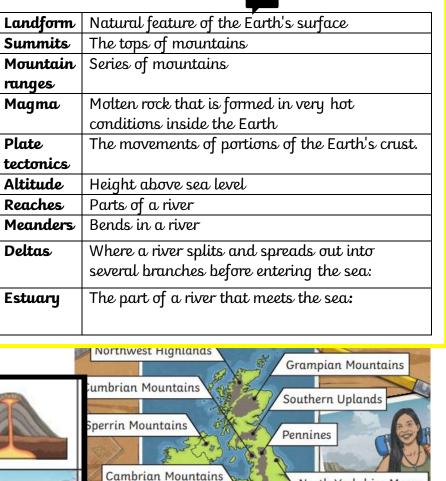
1. What I know already:

Know the names of and locate the seven continents of the world. (Y1) Know the names of and locate the five oceans of the world. (Y1) Describe human and physical features of London, Edinburgh, Cardiff, Belfast. (Y2) Name and locate 4 mountain ranges in Europe (Apennines, Carpathian, Alps, Pyrenees, Ural, Caucasus, Balkan, Scandinavian).(Y3) Know the highest mountain in Europe is Mount Elbrus in the Caucasus mountain range. (Y3)

<u>What I am going to learn – My Sticky Knowledge</u> 2.

- Know physical features of a river (source, mouth, tributary, river bed, meanders, deltas, estuaries) and the difference between different features.
- Know the names of a number of the world's highest mountains •
- Name the three types of mountains and describe how each type is formed.

3. Key vocabulary




Dartmoor

Fold

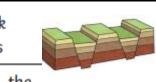
mountains

Tectonic plates

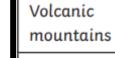


Fault-block mountains

> earth's surface open up, some chunks of rock are pushed up, some down.



Cracks in the



Formed around volcanoes and made of layers ash and cooled lava.